# Romsdalseggen





Spectacular 360 ° view to famous mountains and the Romsdalsfjord



# Romsdalseggen



One of the most amazing hikes in the Romsdal area on the ridge of Romsdalseggen. Great hike, breathtaking views and lovely landscape to walk in.

The hike goes like this

Starts at the car park in Vengedal. Follow the road a short distance, and take the path to the right just before the bridge. It is well marked. After a few hundred meters you will pass a cabin and the trail takes off to the right a bit after the cabin. Follow the well marked path up the hill. About halfway up the hillside you cross the stream on the bridge, and continue on the path to the left of the river.


At the pathcrossing you turn left and follow the path up the boulder in the slightly steep mountain side, to the top of the ridge.

To have an even more spectacular view you turn to the left when you come to the top and follow the ridge up to Blånebba. Fantastic views when you reach the summit. This takes an hour to/from extra, but is highly recommended.

Follow the path towards Åndalsnes on the top ridge the whole way. At Halsaskaret steep descent and steep ascent up to Mjølvafjellet, secured with chains.

At Romsdalseggen the path has a good cover of vegetation. You will be walking on top of the ridge, this is fairly broad, and the path is good. You don't have to bend over the cliff if you are afraid of the hights!

Gentle descent from Mjølvafjellet to Nesaksla, then steep descent to Åndalsnes. Take Your time on the last section, it is a steep but well marked path. Nordic walking sticks are recommended.









### DESCRIPTION Romsdalseggen

(1) 7 h

|←>| 10.3 km

970 m

Marked

Ja Fe Ma Ap Ma Ju Ju Au Se Ok No De

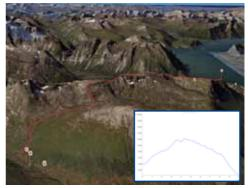
#### INFO


Venjesdalen Area: County: Rauma Path: Marked path Lowest point: 31 m Highest point: 1 222 m

#### **STARTPOSITION**

Startposition: Venjedalssetra 6934476 - 439604 UTM (32): **Desimalgrader:** 62.53631 - 7.82618

Altitude startpoint: 380 m









## Romsdalseggen Family – less steep – less exposed



One of the most amazing hikes in the Romsdal area on the ridge of Romsdalseggen. Choose the hike that suits you best, then you will enjoy the hike! Great hike, breathtaking views and lovely landscape to walk in. Romsdalseggen Family avoids the steepest part of Romsdalseggen.

The hike goes like this

Starts at the car park in Vengedal. Follow the road a short distance, and take the path to the right just before the bridge. It is well marked. After a few hundred meters you will pass a cabin and the trail takes off to the right a bit after the cabin. Follow the well marked path up the hill. About halfway up the hillside you cross the river on the bridge, and continue on the path to the left of the river.

At the path-crossing you walk straight forward, and to the pond and cabin Kaffikjelbua. Follow the path to the left of the cabin, cross the stream. Walk on the left side of the stream and follow the path that goes to the left and upwards. Just before you reach the top of the ridge you turn to the right to Mjelvaskaret. The view is spectacular, and you will see Vengetindene, Trollveggen, Trollstigen, Kongen, Dronningen, Bispen, the Romsdalsfjord and Åndalsnes.

Follow the path to the right towards Åndalsnes on the top ridge the whole way. At Romsdalseggen the path has a good cover of vegetation. You will be walking on top of the ridge, this is fairly broad, and the path is good. You don't have to bend over the cliff if you are afraid of the hights!

Gentle descent from Mjelvaskaret to Nesaksla, then steep descent to Åndalsnes. Take Your time on the last section, it is a steep but well marked path. Nordic walking sticks are recommended.











#### DESCRIPTION Romsdalseggen via Mjelvaskaret

<u>‡</u> 937 m

Marked

Ja Fe Ma Ap Ma Ju Ju Au Se Ok No De

#### INFO

Area: Venjesdalen
County: Rauma
Path: Marked path
Lowest point: 50 m
Highest point: 1 089 m

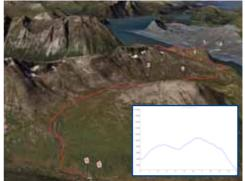
## **STARTPOSITION**

 Startposition:
 Venjedalssetra

 UTM (32):
 6934476 - 439604

 Desimalgrader:
 62.53631 - 7.82618

Altitude startpoint: 380 m









Please contact us:

For further information Visitandalsnes.com

facebook.com/romsdalseggen

Romsdal.com

Bus to Romsdalseggen ridge every day 9.30 from 1.july - 30. september from Åndalsnes Skysstasjon.